Infrastructure Funding Statement

Reported Year
1 April 2020 to 31 March 2021

Contents

- 1. <u>Introduction</u>
- 2. Executive Summary
- 3. Community Infrastructure Levy (CIL) contributions for 2020 to 2021
 - 3.1 CIL Funding Summary
 - 3.2 CIL Main Fund
 - 3.3 CIL Neighbourhood Allocation
 - 3.3.1 CIL Local Council Allocation
 - 3.3.2 CIL Ward Neighbourhood Allocation
- 4. Section 106 (S.106) planning obligation contributions for 2020 to 2021
 - 4.1 S.106 financial contributions received
 - 4.2 S.106 financial contributions spent
 - 4.3 S.106 financial contributions not required and returned
 - 4.4 S.106 financial contributions allocated but not yet spent
- 5. Estimated future income from developer contributions
 - 5.1 Value of CIL set out in all Demand Notices issued in the reported year
 - 5.2 Value of S.106 planning obligations entered into in the reported year
- 6. Planning for infrastructure expenditure
 - 6.1 What do developer contributions deliver?
 - 6.2 Future spending priorities
- 7. <u>Conclusion</u>

Appendix 1: Southend 2050 Outcomes

Tables

Summary Table 1: Community Infrastructure Levy (CIL) Funds 2020 to 2021

Summary Table 2: Section 106 (S.106) Planning Obligation Funds 2020 to 2021

Table 1: Total CIL Summary

Table 2: Details of CIL Ward Neighbourhood Allocations

Figure 1: CIL Ward Neighbourhood Allocations by 2050 Outcomes

Table 3: Details of S.106 income received to date in financial year 2020 to 2021 (as at 31 March 2021)

Figure 2: Contribution of S.106 income received to achieving 2050 Outcomes

Table 4: Details of S.106 expenditure in financial year 2020 to 2021

Figure 3: S.106 expenditure by 2050 Outcomes

Table 5: Details of S.106 financial contributions allocated to projects (but not yet spent) in financial year 2020 to 2021

Table 6: Details of planning obligations entered into during the reported year 2020 to 2021

Photographs

Image 1: xxx Image 2: xxx

1. Introduction

Local authorities are required to publish an annual infrastructure funding statement (IFS) providing details of developer contributions to infrastructure¹ from the Community Infrastructure Levy (CIL)² and Section 106 (S.106) planning obligations³.

Southend-on-Sea Borough Council became a CIL Charging Authority, and commenced CIL charging, in July 2015; and has been securing developer contributions through planning obligations since the introduction of Section 106 of The Town and Country Planning Act 1990 (as amended).

For the purpose of this IFS, the Reported Year is the financial year from 1 April 2020 to 31 March 2021.

The COVID-19 pandemic has had a significant impact on Community Infrastructure Levy (CIL) and Section 106 planning obligation (S106) receipts and expenditure in 2020 to 2021.

Further information regarding CIL and S.106 planning obligations can be found on the <u>Council's website</u> or obtained from the <u>Planning Portal</u> or the Government's online <u>Planning Practice Guidance</u>.

¹ Regulation 121A of the Community Infrastructure Levy (CIL) Regulations 2010 (as amended). The matters included in this IFS reflect the requirements set out in Schedule 2 of the regulations.

² The Community Infrastructure Levy (CIL) is a charge which can be levied by local authorities on new development in their area. It is an important tool for local authorities to use to help them deliver the infrastructure needed to support development in their area.

³ Planning obligations under Section 106 of the Town and Country Planning Act 1990 (as amended), commonly known as S.106 agreements, are a mechanism which make a development proposal acceptable in planning terms, that would not otherwise be acceptable. They are focused on site specific mitigation of the impact of development.

2. Executive Summary

▼ Summary Table 1: Community Infrastructure Levy (CIL) Funds 2020 to 2021

	Total value of CIL set out in all Demand Notices issued in the reported year	£324,457.00
<u> </u>	Total amount of CIL receipts carried over from previously reported years	£1,548,586.05
Υe 02	Total amount of CIL receipts in reported year	£484,436.65
9d 0 2	Total amount of CIL expenditure in reported year	£31,665.27
Reported Year 2020 to 2021	Total refunds⁴ in reported year	£19,221.70
950 020	Total amount transferred to other organisations in reported year	£2,558.04
2 8	Total amount of CIL allocated but unspent in reported year	£45,215.02
	Total amount of CIL collected in any year unspent at the end of reported year	£1,934,362.67
▼ Sum	nmary Table 2: Section 106 (S.106) Planning Obligation Funds 2020 to 2021 ⁵	
√.	Total amount of money to be provided under any planning obligations which were entered into during reported year ⁶	tbc
to 2021	Total amount of money under any planning obligations carried over from previously reported years which had not been allocated and was available to spend at the start of reported year ⁷	£1,736,816.96
2020	Total amount of money under any planning obligations carried over from previously reported years which was allocated but not spent at the start of the reported year	£1,450,000.00
<u>_</u>	Total amount of money under any planning obligations which was received in reported year	£908,192.31
Year	Total amount of money under any planning obligations which was spent in reported year	£43,105.50
	Total amount of money under any planning obligations transferred to other organisations in reported	£0.00
T T	year	
Reported	Total amount of money under any planning obligations which was allocated but not spent at the end of	£2,325,106.42
8	the reported year	01 -00 -0- 0-
	Total amount of money under any planning obligations unspent at the end of reported year	£1,726,797.35

⁴ Refunds may be given pursuant to CIL Regulation 74A or 74B (Abatement) or 75 (Overpayment).

⁵ Figures correct at time of preparation of this report but may be subject to adjustments.

⁶ This figure relates to either development that has yet to commence or implemented schemes for which the due date for contributions has not yet been reached i.e. the contributions have not been received and cannot be guaranteed to be received. The figure cannot be confirmed as the developments concerned included an outline planning permission, details of which have yet to be agreed.

⁷ Update to figure stated in the IFS for 2019/20, which was stated as £1,745,205.39.

3. Community Infrastructure Levy (CIL) contributions for 2020 to 2021

3.1 **CIL Funding Summary**

Table 1 sets out the CIL financial summary for 2020 to 2021 for the period from 1 April 2020 to 31 March 2021.

▼ Table 1: Total CIL Summary

v rabio ii rotai die danimary	
Total CIL receipts carried over from previously reported years ⁸	£1,548,586.05
Total CIL receipts ⁹ in reported year including:	£484,436.65
CIL receipts in CIL Main Fund in reported year	£387,964.63
CIL receipts in CIL Neighbourhood Allocation in reported year (15% of total receipts less surcharges)	£72,250.19
CIL received for administrative expenses in reported year (5% of reported year total)	£24,221.83
Total CIL receipts carried over from previously reported years and received in reported year	£2,033,022.70
Total amount of CIL applied to administrative expenses in the reported year ¹⁰	£23,202.96
Total expenditure from CIL Ward Neighbourhood Allocation ¹¹ in reported year	£8,462.31
Total amount of CIL transferred to Leigh Town Council (LTC) from the reported year (Local Council	£2,558.04
Neighbourhood Allocation)	
Total refunds ¹² in reported year	£19,221.70
Total CIL receipts in CIL Main Fund and CIL Ward Neighbourhood Allocation unspent at the end	£1,979,577.69
of the reported year ¹³	
Total CIL Ward Neighbourhood Allocation amount allocated but unspent in the reported year ¹⁴	£45,215.02
Total CIL receipts in CIL Main Fund and CIL Ward Neighbourhood Allocation yet to be allocated	£1,934,362.67
and remaining available to spend at the end of the reported year	

⁸ This includes all unspent receipts within the CIL Main Fund and CIL Ward Neighbourhood Allocation.

⁹ This figure comprises total funds received in financial year 2020 to 2021 only i.e. does not include the value of any unpaid invoices raised in the reported year. In addition, CIL receipts include the value of land payments and infrastructure payments made in respect of CIL charges.

¹⁰ Amount reduced by £1,018.87 to take into account refunds in reported year.

¹¹ See Table 2 for a detailed breakdown.

¹² Refunds may be given pursuant to CIL Regulation 74A or 74B (Abatement) or 75 (Overpayment).

¹³ This figure can include the value of acquired land on which development consistent with a relevant purpose has not commenced OR the acquired land has been used or disposed of for a purpose other than the relevant purposes and the amount deemed to be CIL by virtue of regulation 73(9) has not been spent AND the value of infrastructure if the infrastructure has not been provided.

¹⁴ See Table 2 for a detailed breakdown.

3.2 CIL Main fund

The CIL Main Fund is to be spent on strategic infrastructure that is considered essential to deliver the growth identified in the Borough's Local Development Plan. This infrastructure was initially identified in the CIL Infrastructure Delivery Plan 2015 ('IDP') but is under review as part of the new Southend Local Plan.

▼ CIL Main Fund (summary)	
Main Fund carried over from previously reported years	£1,372,534.97
Main Fund receipts for the reported year	£387,964.63
Total refunds ¹⁵ in the reported year	£15,377.36
Main Fund expenditure for the reported year	£0.00
Main Fund retained at the end of the reported year	£1,745,122.24

3.3 CIL Neighbourhood Allocation

▼ Neighbourhood Allocation (summary)	
Neighbourhood Allocation carried over by Southend-on-Sea Borough Council from previously reported	£176,051.08
years	
Total Neighbourhood Allocation receipts for the reported year including funds to be transferred to LTC	£72,250.19
Total CIL receipts to be transferred to LTC for the reported year	£2,558.04
Total refunds ¹⁶ in the reported year	£2,825.47
Neighbourhood Allocation expenditure for the reported year excluding funds transferred to LTC	£8,462.31
Total CIL Ward Neighbourhood Allocation unspent at the end of the reported year	£234,455.45
Total CIL Ward Neighbourhood Allocation amount allocated but unspent in the reported year ¹⁷	£45,215.02
Total CIL Ward Neighbourhood Allocation yet to be allocated and remaining to spend at the end of the reported year	£189,240.43

¹⁵ Refunds may be given pursuant to CIL Regulation 74A or 74B (Abatement) or 75 (Overpayment).

¹⁶ Refunds may be given pursuant to CIL Regulation 74A or 74B (Abatement) or 75 (Overpayment).

¹⁷ See Table 2 for a detailed breakdown.

3.3.1 CIL Local Council Allocation

▼ Local parish council: Leigh Town Council (LTC)	
Total CIL receipts allocated to LTC for the reported year	£4,510.51
Ward breakdown:	
CIL receipts within Belfairs (within LTC boundary)	£353.38
CIL receipts within Blenheim Park (within LTC boundary)	£0.00
CIL receipts within Leigh	£1,433.92
CIL receipts within West Leigh	£2,723.21
Deductions ¹⁸ from allocated amount in reported year:	
Leigh – refund in relation to permission ref. 17/01702/FUL	£1,923.58
 West Leigh – refund in relation to permission ref. 18/00152/FUL 	£28.89
Details of any requests for repayment of CIL receipts from LTC that have not been applied to support the	
development of its area within 5 years of receipt:	
Total value of CIL receipts requested to be returned from LTC	£0.00
 Total value of CIL receipts yet to be recovered from LTC for the reported year 	£0.00
Total CIL receipts to be transferred to LTC for the reported year	£2,558.04

Leigh-on-Sea Town Council's CIL Annual Reports, setting out details of expenditure, are published on the Parish Council's website: http://www.leighonseatowncouncil.gov.uk

¹⁸ Refunds may be given pursuant to CIL Regulation 74A or 74B (Abatement) or 75 (Overpayment).

3.3.2 CIL Ward Neighbourhood Allocation

The CIL Ward Neighbourhood Allocation must be spent on schemes that will help support development of the ward area by funding either: a) the provision, improvement, replacement, operation or maintenance of infrastructure; or b) anything else that is concerned with addressing the demands that development places on an area.

Details relating to expenditure of the Neighbourhood Allocation within Southend-on-Sea Borough Council Wards in the reported year are set out in Table 2 below.

The contribution this CIL expenditure makes to particular Southend 2050 Outcomes¹⁹ is shown in Figure 1 below. The main focus of investment has been on 'a range of initiatives help increase the capacity for communities to come together to enhance their neighbourhood and environment'.

Committed funds are predominantly allocated to make 'our streets and public spaces are valued and support the mental and physical wellbeing of residents and visitors'.

More information on Southend 2050 is provided in Appendix 1, including a list of all the 2050 Outcomes.

¹⁹ See <u>www.southend.gov.uk/downloads/file/6148/southend-2050-ambition</u> for further details.

▼ Table 2: Details of CIL Ward Neighbourhood Allocations

Ward	Receipts in 2020 to 2021 (£)	Funds carried over from previously reported years (£)	Expenditur for the reported year (£)	for the	Funds retained at the end of the reported year (£)		Total budget allocated to each itemised project (£)	committed funds to be	commitments (£)
Chalkwell	485.46	14,102.62	0	873.00 ²⁰	13,715.08	n/a	0	0	13,715.08
Eastwood Park	1,988.43	3,173.37	661.00	0	4,500.80	Tree planting between Eastwood and Oakwood parks	2,191.20	1,530.20	2,970.60
Kursaal	0.00	3,141.35	1,260.00	0	1,881.35	Name Sign for Christchurch Park similar to those installed at the Borough's other parks	1,495.00	235.00	1,646.35
Milton	673.48	27,962.09	6,541.31	0	22,094.26	Milton Park improvements	5,000.00	18,315.23	3,779.03
						Street signs	2,000.00		
						Park Street replacement bollards*	2,856.54		
						Whitegate Play Space	15,000.00		
Prittlewell	0.00	34,610.54	0	0	34,610.54	n/a	0	0	34,610.54

_

 $^{^{\}rm 20}$ Refund in relation to permission ref. 15/01485/FUL.

Ward	Receipts in 2020 to 2021 (£)	Funds carried over from previously reported years (£)	Expenditure for the reported year (£)	Refunds for the reported year (£)	Funds retained at the end of the reported year (£)		Total budget allocated to each itemised project (£)	committed funds to be	commitments (£)
Shoebury- ness	2,973.62	12,707.58	0	0	15,681.20	East Beach Improvements	tbc	8,418.39	7,262.81
						Resurfacing Shoebury High Street ²¹	8,418.39		
South- church	190.55	1,711.55	0	0	1,902.10	Southchurch Speedwatch	444.35	444.35	1,457.75
St Laurence	19,671.81	3,133.28	0	0	22,805.09	Signs and trees	tbc	174.90	22,630.19
						Whip hedge planting	174.90		
St Lukes	672.50	543.97	0	0	1,216.47	n/a	0	0	1,216.47
Thorpe	1,277.06	12,926.19	0	0	14,203.25	Tree planting	tbc	7,945.59	6,257.66
						Street furniture improvement	7,945.59		
Victoria	39,396.00	19,137.80	0	0	58,533.80	n/a	0	0	58,533.80
West Shoebury	35.33	6,385.30	0	0	6,420.63	n/a	0	0	6,420.63
West- borough	0.00	5,834.45	0	0	5,834.45	Signposting	1,151.36	1,151.36	4,683.09

²¹ Funds committed but feasibility issues; therefore, alternative project may be identified.

Ward	Receipts in 2020 to 2021 (£)	Funds carried over from previously reported years (£)	Expenditure for the reported year (£)	for the	Funds retained at the end of the reported year (£)	the	Total budget allocated to each itemised project (£)	committed funds to be	Available funds after commitments (£)
Belfairs (outside LTC boundary)	0.00	3,846.06	0	0	3,846.06	n/a	0	0	3,846.06
Blenheim Park (outside LTC boundary)	375.44	26,834.94	0	0	27,210.38	Mendip Wildlife Garden	2,000	7,000	20,210.38
Total:	67,739.68	176,051.09	8,462.31	873.00	234,455.46	Blenheim Park 'Makeover'	5,000	45,215.02	189,240.43

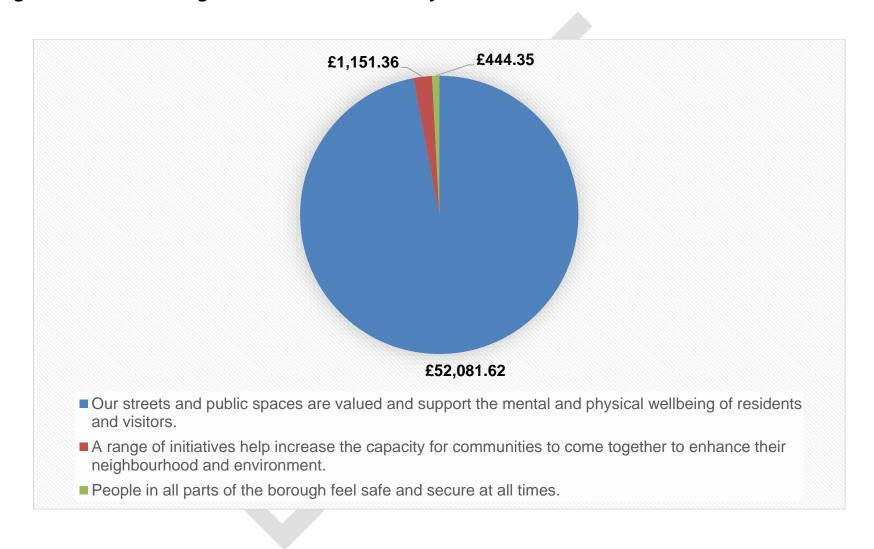
The contribution this CIL expenditure makes to particular Southend 2050 Outcomes²² is shown in Figure 1 below and reflects column 8 ('Total budget allocated to each itemised project (£)') of Table 2 above. The main focus of investment has been on a range of projects to ensure that 'Our streets and public spaces are valued and support the mental and physical wellbeing of residents and visitors.'

More information on Southend 2050 is provided in Appendix 1, including a list of all the 2050 Outcomes.

_

²² See www.southend.gov.uk/southend2050 for further details

▼ Figure 1: CIL Ward Neighbourhood Allocations by 2050 Outcomes



4. Section 106 (S.106) planning obligation contributions for 2020 to 2021

The total amount of money under any planning obligations carried over from previously reported years, which had not been allocated and was available to spend at the start of the reported year was £1,736,816.96 ²³.

The total amount of money received through planning obligations, agreed in any year, retained at the end of the reported year (less £2,325,106.42 allocated funds) was £1,726,797.35 ²⁴.

4.1 S.106 financial contributions received

Income received during the reported year 2020 to 2021 amounted to £908,192.31.

▼ Table 3: Details of S.106 income received to date in financial year 2020 to 2021 (as at 31 March 2021)

Site Address	Application no.		Amount received (£)		Service area	Purpose
258 Leigh Road Leigh-On-Sea Essex	18/00484/FULM	03/07/2018	34,835.00	07/07/2020	Education	To be used by the Council for the expansion project at St Bernard's High School [Amount added to £1,286.54 already received in previously reported years – total £36,121.54]

²³ Correct at time of preparation of this report but may be subject to adjustments.

²⁴ Correct at time of preparation of this report but may be subject to adjustments.

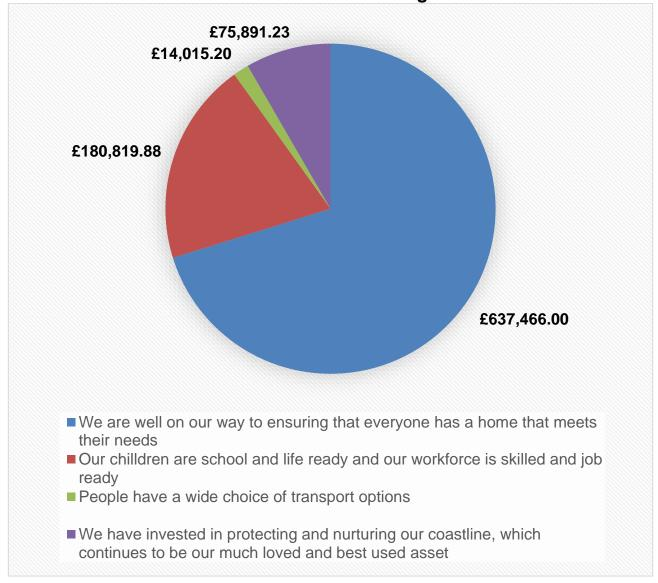
Site Address	Application no.	Date of S.106 agreement		Date	Service area	Purpose
Car Park At 27 Victoria Avenue Southend-On- Sea Essex SS2 6AL	18/02151/FULM		4,015.20	04/11/2020	Traffic/ transport	To cover the cost of the alteration to the Traffic Regulation Order required for the provision of loading bays and the relocation of parking bays in association with the Development
			10,891.23	04/11/2020	Parks and open spaces	Towards biodiversity mitigation management, protection and education associated with Sites of Special Scientific Interest (SSSIs), Special Areas of Conservation (SACs), Special Protection Areas (SPAs) and Ramsar sites in the Borough of Southend on Sea required as a consequence of the Development
			145,984.88	04/11/2020	Education	For the Phase 2 expansion project at Southchurch High School or any other such similar project that seeks to address the increased demand for secondary school places created as a consequence of this Development
Shoebury Garrison, Ness Road	14/00153/DOV	15/01/2015	65,000.00	29/10/2020	Civil Engineering	For the repair and maintenance of the sea wall and associated structures at Shoebury Garrison
						[Amount added to £178,500 already received in previously reported years – total £243,500]

Site Address	Application no.	Date of S.106 agreement	Amount received (£)	Date received	Service area	Purpose
University Of Essex Southend, Princess Caroline House 1 High Street Southend On Sea Essex SS1 1JE	04/01561/FUL	15/05/2006	10,000.00	01/01/2020	Traffic/ transport	To be spent on improving pedestrian facilities and providing cycle spaces on Luker Road and other areas within the vicinity of the development to enhance sustainability
257 - 285 Sutton Road	11/01727/DOV	04/12/2012	637,466.00	01/03/2021	Strategic Housing	For the provision of affordable housing within the borough
Southend-On- Sea Essex					J	C
Total:			908,192.31			

Figure 2 below indicates the contribution of S.106 income received towards achieving 2050 Outcomes²⁵. Most of the contributions are to be targeted towards the outcome 'We are well on our way to ensuring that everyone has a home that meets their needs'. Other outcomes that will benefit from S.106 income are 'Our children are school and life ready and our workforce is skilled and job ready', 'People have a wide choice of transport options', 'We have invested in protecting and nurturing our coastline, which continues to be our much loved and best used asset', and 'People in all parts of the Borough feel safe and secure at all times'.

²⁵ See www.southend.gov.uk/downloads/file/6148/southend-2050-ambition for further details.

▼ Figure 2: Contribution of S.106 income received to achieving 2050 Outcomes



4.2 S.106 financial contributions spent

The total amount of money under any planning obligations which was spent in the reported year 2020 to 2021 was £43,105.50.

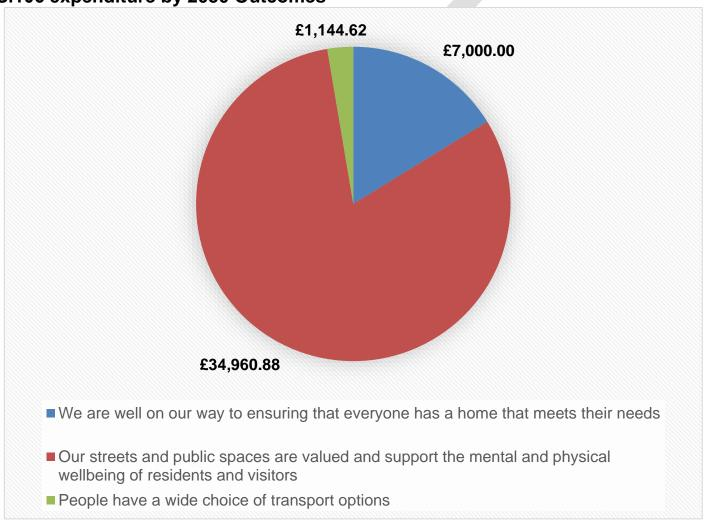
▼ Table 4: Details of S.106 expenditure in financial year 2020 to 2021

Site Address	Application no.	Date of S.106 agreement	Date received	Amount spent (£)	Service area	Purpose
Avenue Works Southchurch Avenue Southend-On-	14/01968/AMDT	05/03/2015	15/10/2015	2,398.45	Culture and Tourism	Provision of public art in the vicinity of the development
Sea						
Essex						
S106 Land at rear 127 High Street SOS (University)	04/01561/FUL	15/05/2006	2006-2020 (payment by instalments)		Traffic/ transport	Spent on improving pedestrian facilities and providing cycle spaces on Luker Road and other areas within the vicinity of the development to enhance sustainability
Hinguar Primary School	14/01672/BC4M	23/04/2015	15/08/2016	4,104.79	Culture and	Provision of public art in the vicinity of the development
Hinguar Street					Tourism	
Shoeburyness						
Southend-On- Sea						
Essex						
SS3 9AN						

Site Address	Application no.	Date of S.106 agreement	Date received	Amount spent (£)	Service area	Purpose
3 Acacia Drive, Thorpe Bay, Essex SS1 3JU	16/00876/DOV	28/07/2016	10/02/2017	7,000.00	Strategic Housing	Feasibility work for Phase 5 and 6 of the HRA Land Review in association with strategic land acquisition for the provision of affordable housing in the borough
Vacant Land Adj Asda North Shoebury Road	03/01504/OUT	20/12/2004 and 07/01/2005	03/03/2015	26,910.00	Parks and Open Spaces	Maintenance of the Shoebury Park extension
Shoeburyness Ajax Works, Station Avenue SOS	03/00130/FUL	05/05/2004	18/06/2010	415.80	Parks and Open Spaces	Maintenance of the public open space at the former Ajax Works
Former Municipal College Playing Fields	00/00273/OUT	17/10/2002 (as amended by agreement	31/10/2012	1131.84	Parks and Open Spaces	Maintenance of the public open space at Lifstan Way
Lifstan Way Southend-on- Sea Essex		dated 01/03/2006)				
SS1 2XX Total:				£43,105.50		

Figure 3 below indicates the expenditure of S.106 income spent by 2050 Outcomes. The main focus of investment has been on ensuring 'Our streets and public spaces are valued and support the mental and physical wellbeing of residents and visitors'.

▼ Figure 3: S.106 expenditure by 2050 Outcomes



4.3 S.106 financial contributions not required and returned

It is confirmed that in financial year 2020 to 2021 no S.106 financial contributions were returned as a consequence of not being required.

4.4 S.106 financial contributions allocated but not yet spent

The funds set out in Table 5 have been allocated to projects but not yet spent. All of the S.106 contributions set out in Table 5 have been allocated to either the Strategic Housing or Education service areas. They will contribute towards the 2050 Outcomes 'We are well on our way to ensuring that everyone has a home that meets their needs' and 'Our children are school and life ready and young people are ready for further education, training or employment'. The Southend 2050 Outcomes are set out in full in Appendix 1.

Total amount of money under any planning obligations which was allocated but not spent at the end of the reported year was £2,325,106.42.

▼ Table 5: Details of S.106 financial contributions allocated to projects (but not yet spent) in financial year 2020 to 2021

Site Address	Application no.	Date of S.106 agreement	Date received	Amount allocated (£)	Service area	Purpose
Essex House, Southchurch Ave, Southend-on- Sea,	16/00116/DOV	06/05/2016	20/09/2016	319,588.23	Strategic Housing	Strategic land acquisition for the provision of affordable housing in the borough
Essex SS1 2LB						

Site Address	Application no.	Date of S.106 agreement	Date received	Amount allocated (£)	Service area	Purpose
3 Acacia Drive,	16/00876/DOV	28/07/2016	10/02/2017	170,458.00	Strategic Housing	Strategic land acquisition for the provision of affordable housing in the borough
Thorpe Bay, Essex SS1 3JU						
32-36 Valkyrie Rd, Westcliff-on- Sea,	17/00893/DOV5	10/10/2017	21/11/2017	218,000.00	Strategic Housing	Strategic land acquisition for the provision of affordable housing in the borough
Essex SS0 8BU						
845-849 London Rd, Westcliff-on- Sea,	16/01030/AMDT	14/07/2016	09/01/2018	142,528.00	Strategic Housing	Strategic land acquisition for the provision of affordable housing in the borough
Essex						
St Hildas School, 13-15 Imperial Ave, Westcliff-on- Sea,	17/00530/AMDT	27/06/2017	09/01/2018	10,556.00	Strategic Housing	Phase 5 or 6 design work for HRA Land Review Project – new affordable homes in the borough
Essex SS0 8NE						

Site Address	Application no.	Date of S.106 agreement	Date received	Amount allocated (£)	Service area	Purpose
H Portsmouth And Son, 1043 London Road, Leigh- on-Sea, Essex SS9	15/01545/FULM	08/03/2016	11/06/2018	279,951.00	Strategic Housing	Strategic land acquisition for the provision of affordable housing in the borough
3JY						
Frankie And Bennys, 18- 20 Southchurch Rd, Southend-on- Sea, Essex SS1 2ND	16/00177/DOV	22/06/2016	18/10/2018	130,232.79	Strategic Housing	Strategic land acquisition for the provision of affordable housing in the borough
258 Leigh Road	18/00484/FULM	03/07/2018	22/01/2020	155,157.98	Strategic Housing	Towards the Next Steps Accommodation Programme to provide permanent and supported accommodation for rough
Leigh-On-Sea Essex						sleepers
LSSGX			07/07/2020	36,121.54	Education	To be used for the expansion project at St Bernard's High School

Site Address	Application no.	Date of S.106 agreement	Date received	Amount allocated (£)	Service area	Purpose
British Heart Foundation, 3-5 High Street, Southend-on- Sea,	15/01496/AMDT and 15/01070/DOV	23/12/2015	26/10/2017	195,918.00	Strategic Housing	£171,685.98 committed to strategic land acquisition for the provision of affordable housing in the borough; £24,232 committed towards the Next Steps Accommodation Programme to provide permanent and supported
Essex SS1 1JE						accommodation for rough sleepers
Heath House And Carby House	15/02019/S106BA	25/02/2016	21/01/2020	520,610.00	Strategic Housing	Towards the Next Steps Accommodation Programme to provide permanent and supported accommodation for rough
Victoria Avenue						sleepers
Southend- On-Sea						
Essex						

Site Address	Application no.	Date of S.106 agreement	Date received	Amount allocated (£)	Service area	Purpose
Car Park At 27 Victoria Avenue	18/02151/FULM	02/07/2019	07/07/2020	145,984.88	Education	To be used for secondary school expansion projects
Southend- On-Sea						
Essex						
SS2 6AL						
Total:				£2,325,106.42		

5. Estimated future income from developer contributions

5.1 Value of CIL set out in all Demand Notices issued in the reported year

The total value of CIL set out in all Demand Notices issued in the reported year (i.e. between 1 April 2020 and 31 March 2021) was £324,457.00.

5.2 Value of S.106 planning obligations entered into in the reported year²⁶

Table 6 below sets out the details of the planning obligations that were entered into during the reported year (i.e. between 1 April 2020 and 31 March 2021). The total amount of money to be provided under planning obligations, which were entered into in the reported year, cannot yet be confirmed as the developments concerned included an outline planning permission (dwelling numbers to be agreed as part of a reserved matters planning application, at which point formulae will be applied to developer contributions).

Table 6 includes details of non-monetary contributions such as affordable housing, open space provision, travel plans and highway works. No monetary value has been attributed to these contributions for the purpose of this report but the infrastructure benefits are noted and are set out in each Section 106 agreement as part of the planning file for each development.

It should be noted that there is no guarantee that the developer contributions set out in this section of the report will be delivered as they may relate to either development that has yet to commence or implemented schemes for which the due date for contributions has not yet been reached.

²⁶ These amounts include some contributions that are stated in Section 106 agreements as a maximum and are subject to agreement between the parties depending on final cost of infrastructure provision required; and also exclude some contributions that are subject to viability assessment or final costing post-commencement.

▼ Table 6: Details of planning obligations entered into during the reported year 2020 to 2021

Site Address	Application no.	Date of S.106 agreement	Obligation	£ contribution requested	Service area
Unit At 411 - 415 Sutton Road Southend-On- Sea Essex SS2 5PH	19/01732/AMDT	15/04/2020	The provisions of the agreement dated 29/03/2017 (details under planning application ref. 16/01503/FULM) to remain in effect on implementation of this new planning permission	n/a	n/a
939 - 953 London Road Leigh-On-Sea Essex SS9 3LQ	20/00633/AMDT	06/11/2020	The provisions of the agreement dated 26/10/2017 (details under planning application ref. 17/00563/OUTM) to remain in effect on implementation of this new planning permission	n/a	n/a

Site Address	Application no.	Date of S.106 agreement	Obligation	£ contribution requested	n Service area
Beaumont Court And Richmond House 61 - 71 Victoria Avenue Southend-On-Sea Essex	20/01095/AMDT	12/02/2021	Public Accessible Area	n/a	Planning
			Public Art Lighting Scheme	n/a	Culture and Tourism
			Residents Community Facility	n/a	Planning
			Management Strategy	n/a	Planning
			Travel Plan	n/a	Traffic/transport
			Affordable housing (52 shared ownership units)	n/a	Strategic Housing

Site Address	Application no.	Date of S.106 agreement	Obligation	£ contribution requested	Service area
Land Between Barge Pier Road And Ness Road Shoeburyness Southend-On-Sea Essex	20/01227/OUTM	26/02/2021	30% Affordable housing (including 60% affordable rent or social rent and 40% shared ownership)	n/a	Strategic Housing
			Education Contribution (For the expansion project at Shoeburyness High School or similar expansion project required as a consequence of the Development to provide additional secondary school places)	tbc	Education
			Highway Works Contribution (for the future upgrade of the highway junction of Campfield Road and Ness Road)		Traffic/transport
			RAMS (Essex Coast Recreation disturbance Avoidance and Mitigation Strategy) Contribution	tbc	Parks and Open spaces
			S106 Monitoring Contribution	10,000	Planning
Total:				tbc	

All S.106 agreements completed can be viewed on the Council's <u>Public Access for Planning</u> system available on our website.

6. Planning for infrastructure expenditure

6.1 What do developer contributions deliver?

Developer contributions, secured through CIL and S.106 planning obligations, provide strategic and site specific infrastructure to support development and growth in the borough. The projects that will be funded, wholly or partly by developer contributions fall within the following infrastructure and affordable housing categories:

- education
- health and social wellbeing
- coastal flood protection
- social and community
- leisure and recreation
- public realm and environment
- affordable housing

6.2 Future spending priorities

The categories listed in paragraph 6.1 above reflect the infrastructure needs identified in the Council's <u>Infrastructure Delivery Plan</u> (<u>February 2015</u>) as identified for the Development Plan period. The current Southend Development Plan covers the period up until 2021 and a review has commenced as part of the new Southend Local Plan. This review will comprise a detailed assessment of infrastructure requirements to support growth.

More detail will be provided in subsequent infrastructure funding statements regarding what infrastructure will be delivered, including when and where once the new Local Plan is adopted. The current CIL Main Fund (as at the end of the financial year 2020 to 2021) is therefore carried forward and it is proposed that its spending will be prioritised as part of the Development Plan review that will identify essential infrastructure required to deliver growth set out in the new Southend Local Plan. S.106 planning obligations will continue meet the statutory tests in regulation 122 of the CIL Regulations 2010 (as amended) and as policy tests in the National Planning Policy Framework. They must be:

- necessary to make the development acceptable in planning terms;
- directly related to the development; and
- fairly and reasonably related in scale and kind to the development.

In accordance with the CIL Regulations 2010 (as amended), the Council will continue to allocated 5% of total CIL receipts to administrative expenses associated with CIL; and 15% of total CIL receipts (less surcharges) to localised neighbourhood projects. Details relating to the governance arrangements (including spending and reporting arrangements) for CIL can be found in the CIL Governance Framework (July 2015).

Decisions relating to S.106 planning obligation requirements are made by the Development Control Committee. Further details in relation to the Council's approach and priorities in respect of seeking planning obligations when considering planning applications can be found in the Supplementary Planning Document <u>Planning Obligations: A Guide to Section 106 and Developer Contributions 2015'</u>.

7. Conclusion

Southend-on-Sea Borough Council is committed to working with its partners to ensure that CIL and S.106 developer contributions are used in a fair and transparent way to maximise the benefits and opportunities arising from development, such as new affordable homes, community infrastructure, jobs and environmental improvements.

If you have any further queries or comments about this statement, please do not hesitate to contact us via email: \$106andClLadministration@southend.gov.uk

Appendix 1: Southend 2050 Outcomes

Southend 2050 is the borough's ambition for the future. It was developed following extensive conversations with those that live, work, visit, do business and study in Southend- on-Sea. These conversations asked people what they thought Southend-on-Sea should be like in 2050 and what steps are needed now, and in the coming years, to help achieve this. The ambition is grounded in the values of Southenders. It is bold and challenging and will need all elements of our community to work together to make it a reality.

The Southend 2050 programme is not about one single publication or statement. It is a mind-set – one that looks to translate the desires of local people and stakeholders into action, something that looks to the long term, but also at the action that is needed now and in the medium-term.

Southend 2050 is made up of the ambition, associated themes and the outcomes we want to achieve. Our Road Map²⁷, and all future delivery plans, strategies and policies will reflect this. The Road Map builds on our existing achievements and outlines what the Council wants to achieve in the coming five years. Our delivery plans will focus on achieving desired outcomes that reflect our ambition.

All the investment set out in this Infrastructure Funding Statement will contribute to achieving the 2050 Outcomes. Please see next page for a breakdown of the 2050 Themes and Outcomes.

²⁷ See www.southend.gov.uk/downloads/file/6148/southend-2050-ambition for further details.

Southend 2050 Themes & Outcomes

PRIDE & JOY	By 2050 Southenders are fiercely proud of, and go out of their way, to champion what our city has to offer.	1. 2. 3. 4.	There is a tangible sense of pride in the place and local people are actively, and knowledgeably, talking up Southend. The variety and quality of our outstanding cultural and leisure offer has increased for our residents and visitors and we have become the region's first choice coastal tourism destination. We have invested in protecting and nurturing our coastline, which continues to be our much loved and best used asset. Our streets and public spaces are valued and support the mental and physical wellbeing of residents and visitors.
SAFE & WELL	By 2050 people in Southend-on-Sea feel safe in all aspects of their lives and are well enough to live fulfilling lives.	1. 2. 3. 4. 5.	People in all parts of the borough feel safe and secure at all times. Southenders are remaining well enough to enjoy fulfilling lives, throughout their lives. We are well on our way to ensuring that everyone has a home that meets their needs. We are all effective at protecting and improving the quality of life for the most vulnerable in our community. We act as a Green City with outstanding examples of energy efficient and carbon neutral buildings, streets, transport and recycling. Residents feel safe and secure in their homes

	By 2050 Southend- on- Sea is a successful city	1.	The Local Plan is setting an exciting planning framework for the Borough.
OPPORTUNITY & PROSPERITY	and we share our prosperity amongst all of our people.	2.	We have a fast-evolving, re-imagined and thriving town centre, with an inviting mix of shops, homes, culture and leisure opportunities.
	ow people.	3.	Our children are school and life ready and young people are ready for further education, training or employment.
		4.	Key regeneration schemes, such as Queensway, seafront developments and the Airport Business Park are underway and bringing prosperity and job opportunities to the Borough.
		5.	Southend is a place that is renowned for its creative industries, where new businesses thrive and where established employers
		6.	and others invest for the long term. Southend provides fulfilling careers for our residents, and enough
		7.	job roles to match the needs of the population. Southend businesses feel supported to respond to economic
			shock; adapt to evolving global markets; and, have the tools to preserve their businesses by responding effectively and positively to change.
	By 2050 we have a	1.	Even more Southenders agree that people from different
ACTIVE &	thriving, active and involved community that feel invested in our city.	2.	backgrounds are valued and get on well together. Residents feel the benefits of social connection, in building and strengthening their local networks through common interests and volunteering.
INVOLVED		3.	Residents are routinely involved in the design and delivery of services.
		4.	A range of initiatives help increase the capacity for communities to come together to enhance their neighbourhood and environment.
		5.	More people have physically active lifestyles, including through the use of open spaces.



By 2050 people can easily get in, out and around our borough and we have a world class digital infrastructure.

- 1. Working with the public transport providers to enhance and encourage the use of the existing provision moving towards a long-term aspiration to open new routes, enabling a wider accessibility to public transport options.
- 2. People have a wide choice of transport options.
- 3. We are leading the way in making public and private travel smart, clean and green.
- 4. Southend is a leading digital city with world class infrastructure that reflects equity of digital provision for the young, vulnerable and disadvantaged.



Published xxxx

This document is published by Southend-on-Sea Borough Council.A summary can be provided in alternative formats such as Braille, audio-tape or in large print.

Translations of this document in alternative languages are also available upon request.

Civic Centre, Victoria Avenue, Southend-on-Sea, Essex SS2 6ER 01702 215000

www.southend.gov.uk